

An Overview of Land Development in Carson City, Nevada

October 2021

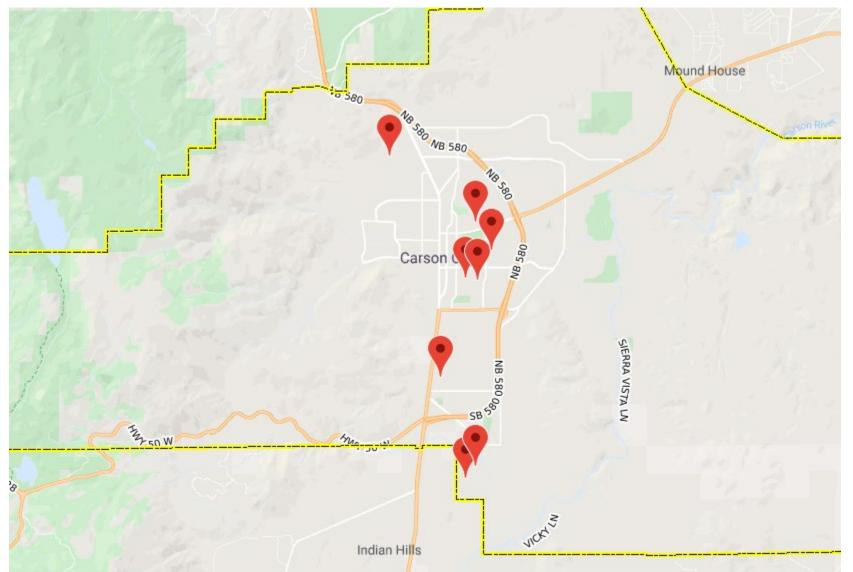
Community Development Department

<u>New Housing</u> <u>Starts</u>

| Single Family Residential | <u>2019</u> 97 | <u>2020</u> 176 | <u>2021 *</u> 138 |
|---|-------------------|--------------------|----------------------|
| Multi-Family Residential | 282 | 0 | 8 |
| • TOTAL | 379 | 176 | 146 |

* Through September 30, 2021

Where is the housing under construction?



ARBOR VILLAS (147 attached SFR)

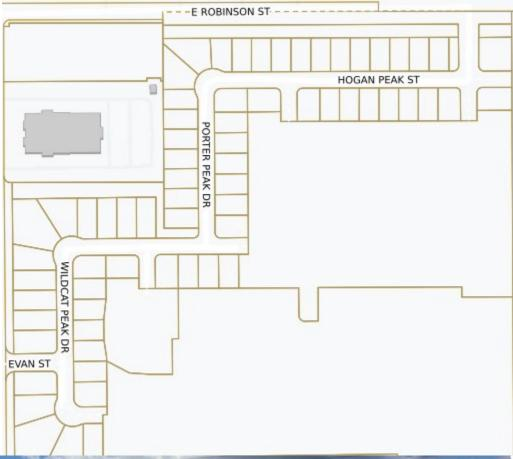
Location: Northside Little Lane





BLACKSTONE RANCH PHASE 1 (189 lots)

Location: North of 5th Street





JACKSON VILLAGE (41 lots)

Location: Northside Eagle Station Lane



LITTLE LANE VILLAGE (149 lots)



MILLS LANDING (142 lots)

Location: Westside State Street



SCHULZ RANCH PH 4 (101 lots)

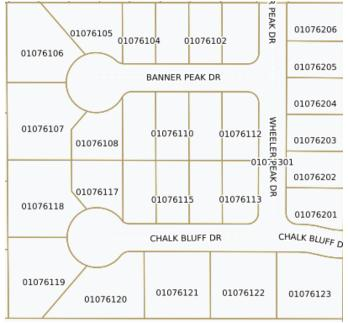
Location: Northside Race Track Road





SCHULZ RANCH – PH 5 (29 lots)

Location: North of Rabe Way



n

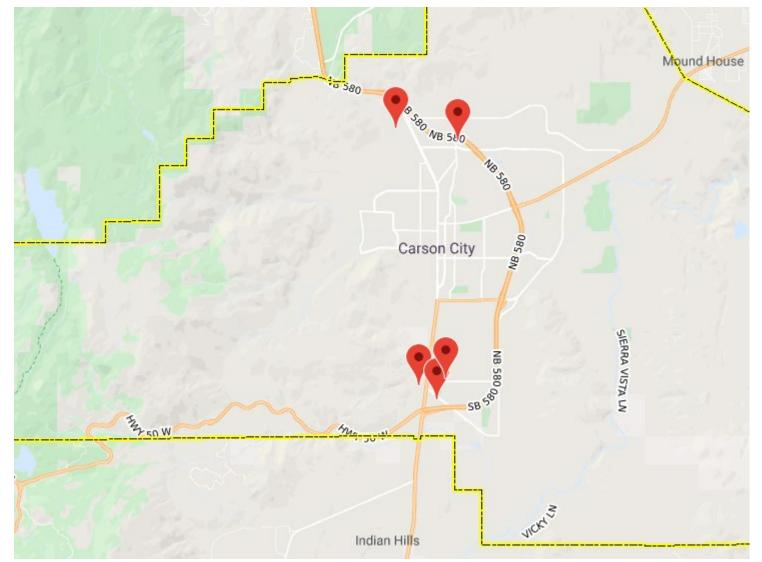


SILVER OAK Phase 23B (29 Lots)

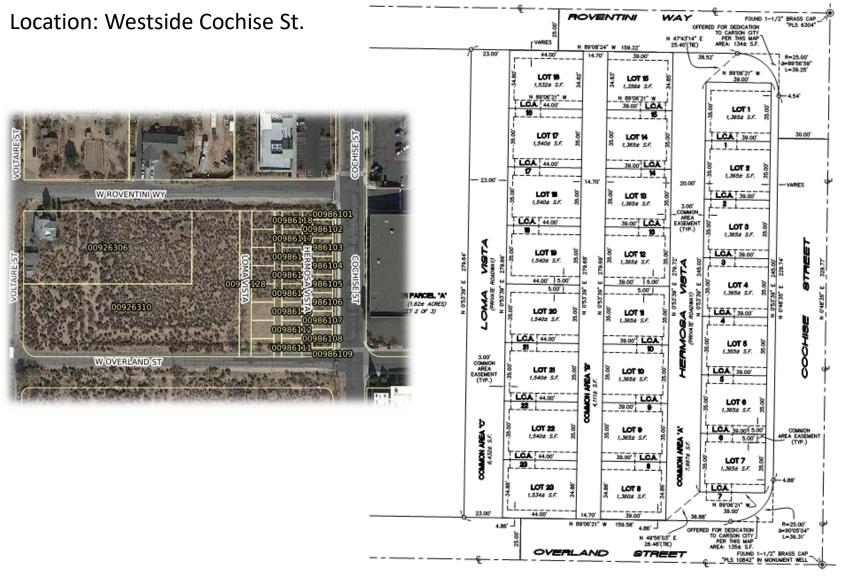




Where is the site under construction in anticipation of building houses?



CLEARVIEW RIDGE (73 lots)



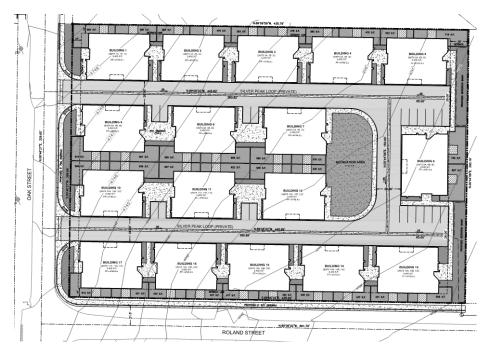
EMERSON COTTAGES (37 lots)

Location: Eastside Emerson Drive



SILVER CREST CONDOMINIUMS (51 lots)

Location: Northeast of the corner of Oak Street and Roland Street





SILVER VIEW TOWNHOMES (34 LOTS)

Location: Northwest corner of Clearview

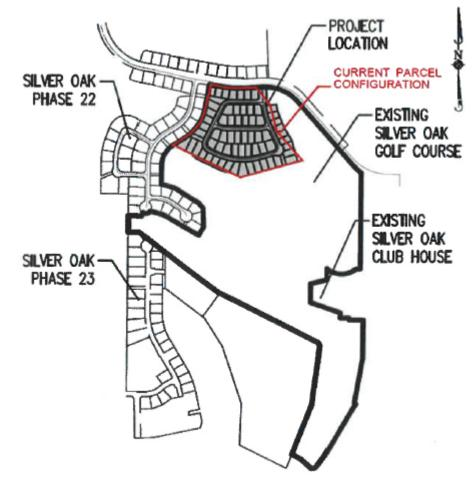
Drive and Silver Sage Drive





SILVER OAK Phase 24 (64 lots)

Location: Southside Silver Oak Drive



Non-Residential Permits

| PERMIT NUMBER | PROJECT LOCATION | BUSINESS /PERMIT TYPE | VALUATION |
|---------------|-----------------------|-------------------------------------|----------------|
| COM-2021-0291 | 2100 E. WILLIAM ST | GROCERY OUTLET TI | \$450,000 |
| COM-2021-0829 | 2100 E. WILLIAM ST | GROCERY OUTLET-DOCK | \$175,000 |
| COM-2021-0159 | 3420 COLLEGE PKWY | T-MOBILE SITE | \$50,000 |
| COM-2021-0432 | 3649 ARROWHEAD DR | MINI STORAGE | \$1,391,308.50 |
| COM-2020-3017 | 2811 S. CARSON ST | LUCKY STRIKE CASINO | \$2,800,000 |
| COM-2020-2453 | 1535 MEDICAL PKWY | PHARMACY TI | \$430,000 |
| COM-2020-2454 | 1535 MEDDICAL PKWY | CLINIC TI | \$901,000 |
| COM-2021-0716 | 4151 E. FIFTH ST/EVMS | 22,248 SF ADDITION | \$11,192,619 |
| COM-2021-0732 | 4151 E. FIFTH ST/EVMS | VESTIBULE | \$50,000 |
| COM-2021-0376 | 1402 W. KING ST/ CCSD | ADDITION/REMODEL | \$800,000 |
| COM-2021-1216 | 2405 S. CURRY ST | 1400 SF METAL DOG SHELTER | \$89,000 |
| COM-2020-2802 | 2405 S. CURRY ST | 1600 SF DOG DAYCARE | \$410,000 |
| COM-2019-0105 | 4881 COCHISE ST | PANERA SHELL | \$950,000 |
| COM-2019-0106 | 4849 COCHISE ST | 6000 SF SHELL BUILDING | \$850,000 |
| COM-2021-1497 | 4849 COCHISE ST | SPORTS CLIPS TI | \$121,793 |
| COM-2021-0702 | 4849 COCHISE ST | JOINT CHIROPRACTIC TI | \$100,000 |
| COM-2021-0941 | 2874 N. CARSON ST | EAGLE MEDICAL EQUIPMENT UPDATES | \$349,000 |
| COM-2020-1393 | 4000 FLINT DR | NEW SCALEHOUSE @CC LANDFILL | \$1,200,000 |
| COM-2020-2588 | 4209 S. CARSON ST | AT&T FACILITY | \$400,000 |
| COM-2021-0870 | 4338 S. CARSON ST | BUSINESS OFFICE | \$160,364 |
| COM-2021-0314 | 3000 CONESTOGA DR | COMMERCIAL REMODEL | \$150,000 |
| COM-2021-0313 | 1894 E. WILLIAM ST #5 | PAPA MURPHYS REMODEL | \$60,000 |
| COM-2021-1168 | 3590 HWY 50 E | TOM EDISS LANDSCAPING-NEW OFFICE | \$60,000 |
| COM-2021-0503 | 2016 S. EDMONDS DR | 8008 SF BATTLEBORN AUTO ADDITION | \$1,016,208.64 |
| COM-2020-2326 | 775 FLEISCHMANN WAY | 240 SF MEDICAL OFFICE TI | \$277,200 |
| COM-2021-1681 | 4250 COCHISE ST | NEW ICE CREAM SHOP | \$50,000 |
| COM-2021-1732 | 1600 MEDICAL PKWY | PHYSICAL THERAPY OFFICE | \$100,000 |
| COM-2021-1610 | 5150 SIGSTROM DR | 7,573 PRODUCT EXCHANGE CENTER | \$1,400,000 |
| COM-2021-1725 | 2401 CONESTOGA DR | COMMERCIAL CONVEYORS | \$120,000 |
| COM-2021-1710 | 1400 MEDICAL PKWY | BACK-UP GENERATORS | \$80,000 |
| COM-2021-1564 | 1718 N. CARSON ST | MOTEL IMPROVEMENTS | \$200,000 |
| COM-2021-1917 | 4849 COCHISE ST | DIAMOND VAULT | \$55,000 |